

HOW RESILIENT IS PEMBA CITY?





- 1. Spatial Dimension
- 2. Population Dynamics
- 3. Economy and Livelihood
- 4. Hazards and Challenges
- 5. Local Government Actions for Risk Reduction



I. SPATIAL DIMENSION

Pemba is the capital city of Cabo Delgado Province, and is divided in 13 Bairros / Residential Units.

The Urban area of Pemba city is 194 km². It has the 1st biggest Bay in Africa and the 3rd biggest in the world after Rio de Janeiro and Sydney







2. POPULATION DYNAMICS

- It has 201.846 people at a growth rate of 8.7%. Of these 101.993 are women whose growth rate is 4.4% and 99.853 men growing at the rate of 4.3%.
- Public transport by bus is provided mainly by private owners.
- Bus service to other districts also available



3. ECONOMY AND LIVELIHOOD

 Tourism, fisheries and commerce are the main economic activities – with the gas and oil project nearby in the Palma District the City of Pemba has gained special attention. Ex. A logistic base has been projected and under construction



3. ECONOMY AND LIVELIHOOD (cont..)

ACCOMOADATION

- competitive

Services and prices.

TOURISM

TRANSPORT – Air (international and domestic airport) competitive









FISHERIES









4. HAZARDS AND CHALLENGES


- Land slides
- Seawater intrusion
- Land degradation / erosion
- High population density in vulnerable areas (slums)



4. HAZARDS AND CHALLENGES (cont)

SEAWATER INTRUSION;







LAND DEGRADATION/EROSION



















4. HAZARDS AND CHALLENGES (cont)

SEAWATER INTRUSION












LAND SLIDES









4. HAZARDS AND CHALLENGES (cont)

HIGH POPULATION DENSITY IN VULNERABLE AREAS









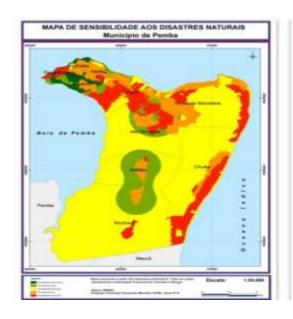




- Vulnerability maps
- Digital cadaster
- Resilient housing
- Local adaptation plan
- Climate change project design and fund raising (COMPACT OF CITIES)
- Smart partnership (Aberdeen City/Scotland; Reggio Emilia/Italy, Sines/Portugal)
- Communication strategy for behavior change
- Plant production and planting



VULNERABILITY MAPS AND DIGITAL CADASTER









SMART AND RESILIENT HOUSING












LOCAL ADAPTATION PLAN - PLA



Community driven to address:

- ☐ City challenges;
- ☐ Development vision;
- ☐ Priorities



COMMUNICATION STRATEGY FOR BEHAVIOUR CHANGE





☐ Community awareness for adaptation measures for risk reduction.



PLANT PRODUCTION AND FORESTATION

PRODUCTION



PLANTING





MANGROOVES







DRAINAGE SYSTEMS







Municipio da Cidade de Pemba



Thank You!

